



Bow Concord I-93 Improvements T-A000(018) 13742

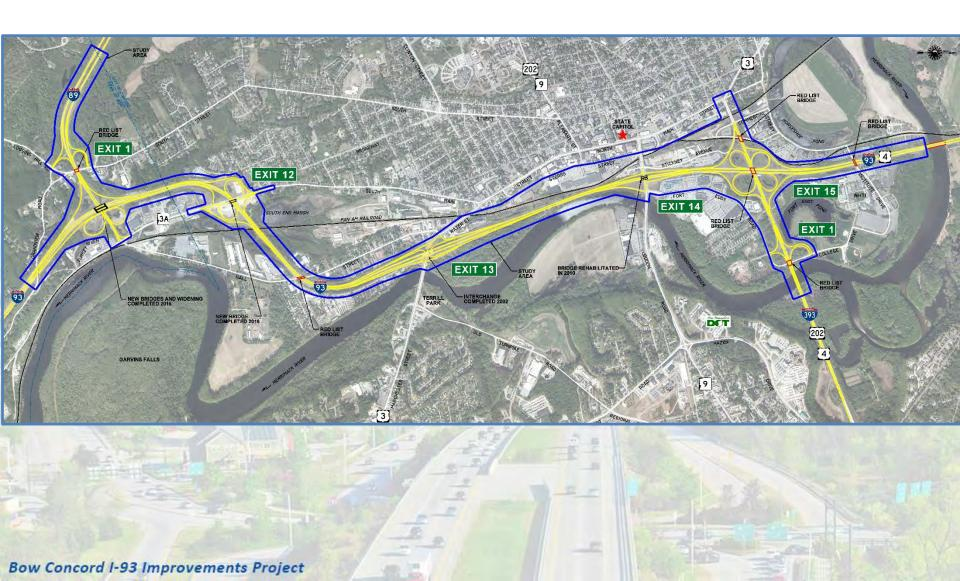
Alternatives Workshop

April 1, 2019





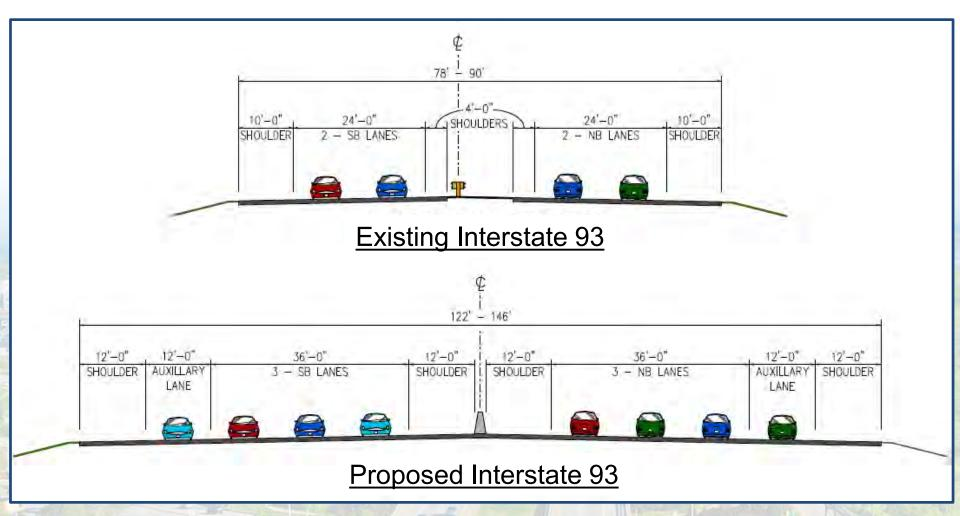
Project Overview







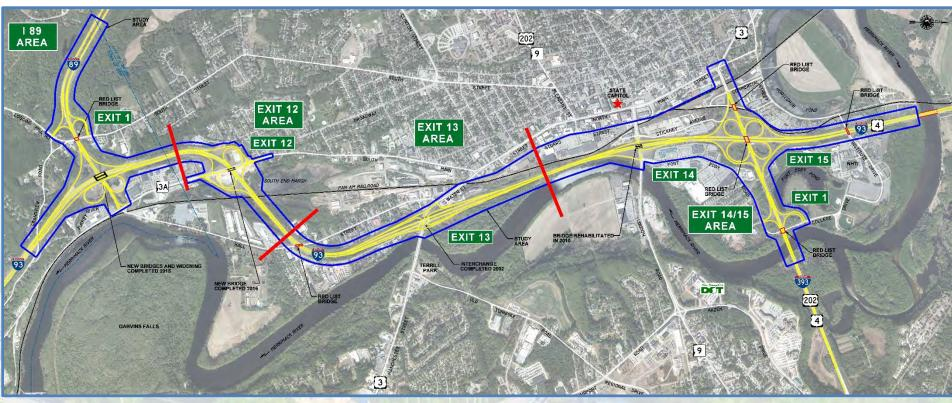
I-93 Typical Sections







Project Goals



- Red List Bridges
- Address Geometric Issues
- Address Operational Issues
- Maintain Access

- Pedestrian/Bicycle Accommodation
- Provide Stormwater Treatment
- Minimize Resource Impacts
- Minimize Property Impacts





Recommended Preferred Alternative



I-89 Area Concept K Exit 12 Area Concept F

Exit 13 Area Concept B

Exit 14/15 Area Concept F2





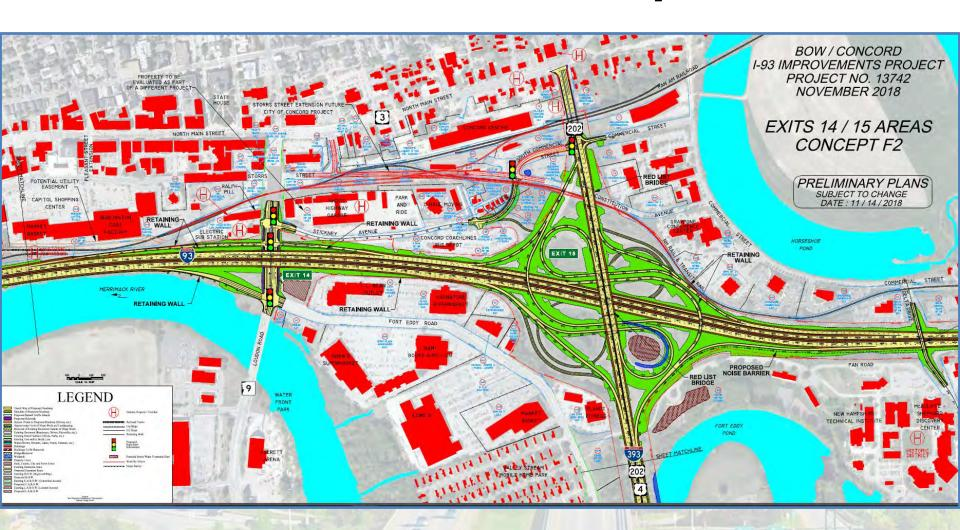
Exit 14/15 Area







Exit 14 / 15 Area - Proposed







Exit 15 - Proposed

- Cloverstack
- Eliminates 2 Loop ramps
- Eliminates 4 weaves
- Maintains all Access







Exit 14 - Proposed



- Modified Diamond
- Eliminates Northbound Entrance Ramp
- Easterly shift of I-93

- Maintains access to Stickney Ave
- Avoids Historic Buildings
- Avoids Unitil Sub-station
- Avoids Railroad corridor





Comments/Concerns

- Clear brush along I-93
- Remove Highway Garage complex on Stickney Avenue
- Consistency with Concord's Vision for I-93
- Pedestrian Access from Downtown to the Merrimack River
- Increased Traffic on Fort Eddy Road
- Loss of the Northbound Entrance ramp at Exit 14





Open Discussion

